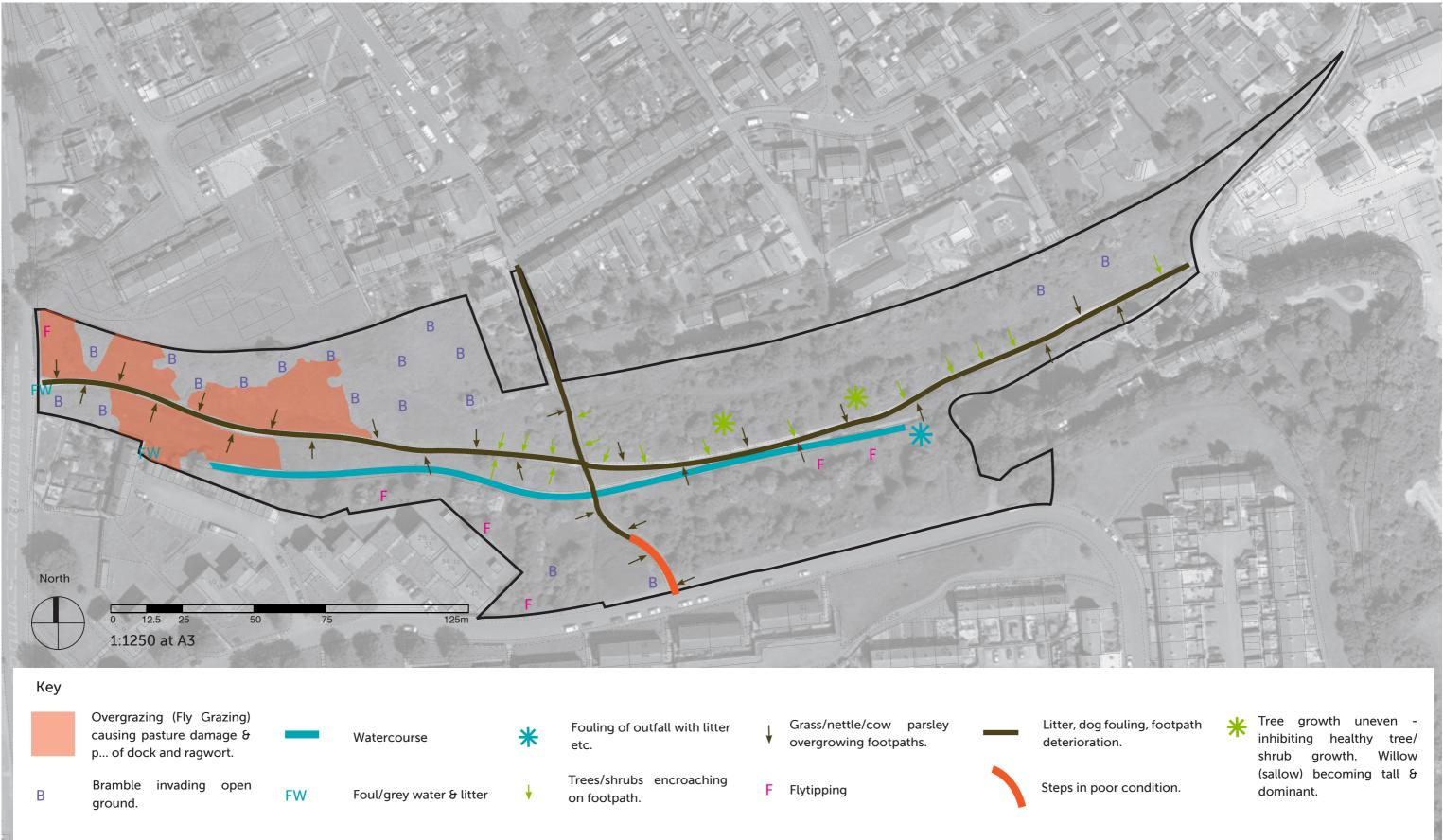
## **Existing Vegetation**



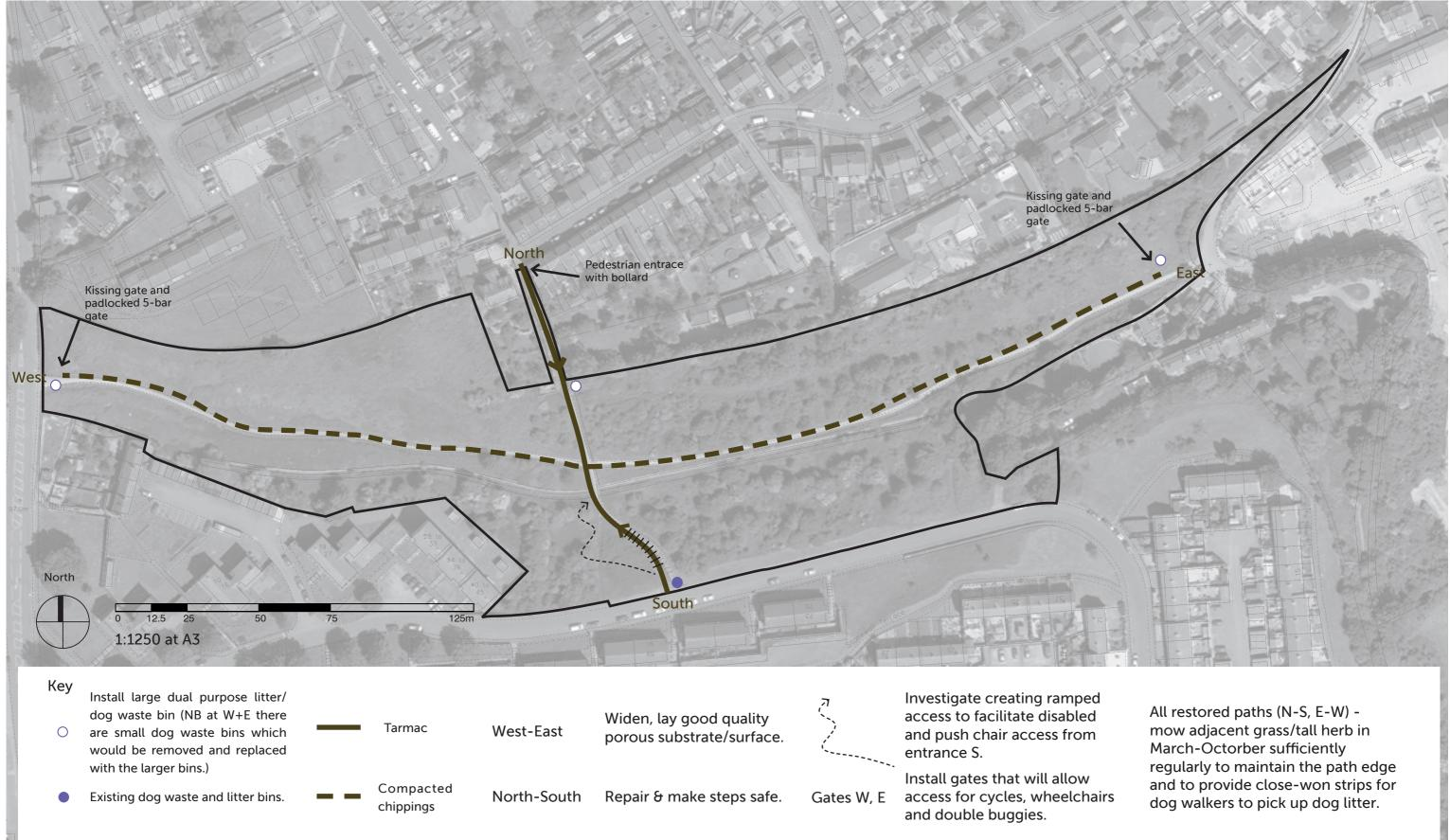
# **Existing Structures and Access**



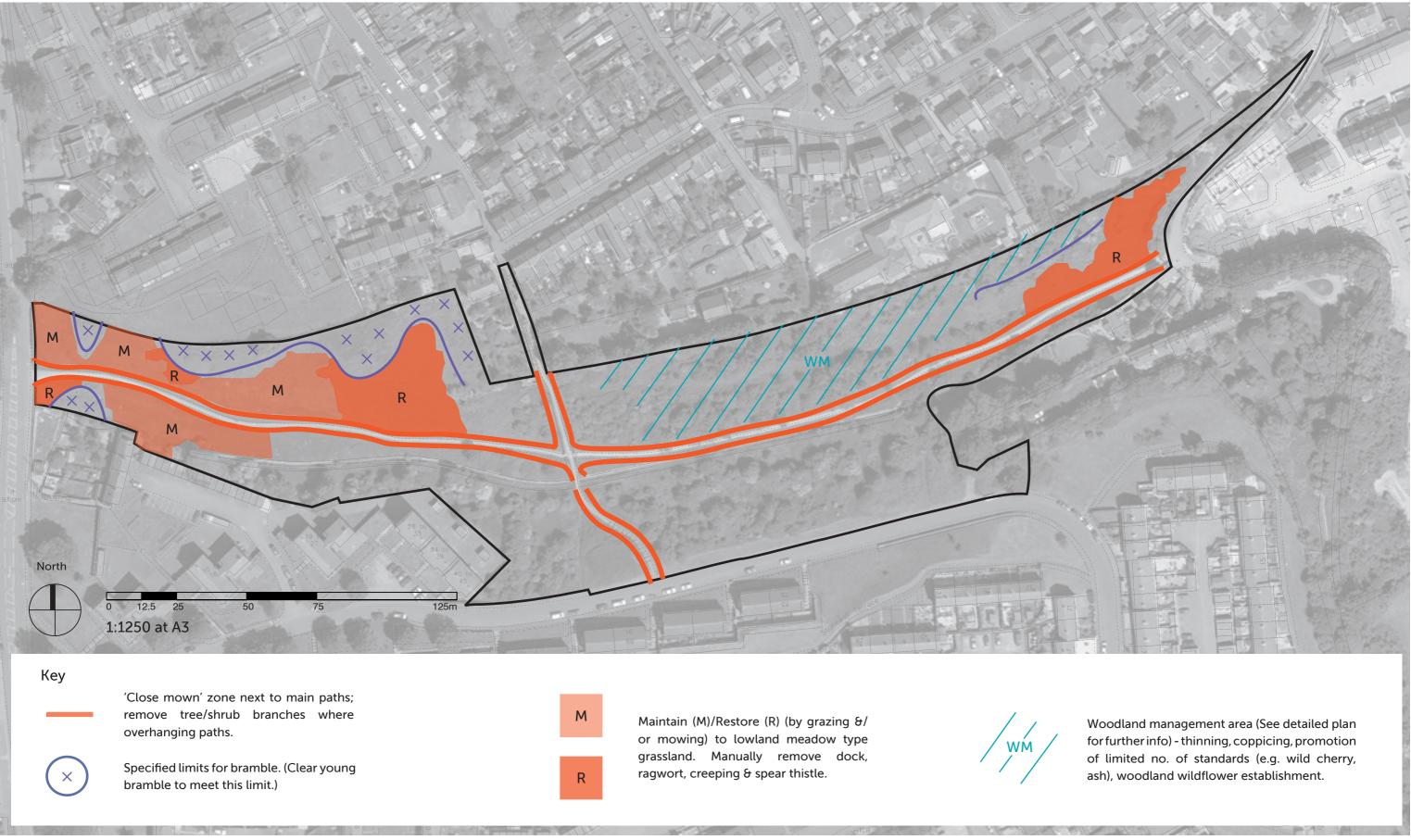
### **Trends and Influences**



#### **Proposed Access**



# Vegetation Management



# Management Zones

